

#### India Meteorological Department (Ministry of Earth Sciences)

## NATIONAL BULLETIN NO. 07 (ARB/03/2022)

TIME OF ISSUE:2030 HOURS IST

DATED: 15.12.2022

FROM: INDIA METEOROLOGICAL DEPARTMENT (FAX NO. 24643965/24699216/24623220)

TO: CONTROL ROOM, NDM, MINISTRY OF HOME AFFAIRS (FAX.NO. 23093750) CONTROL ROOM NDMA (FAX.NO. 26701729) CABINET SECRETARIAT (FAX.NO.23012284, 23018638) PS TO HON'BLE MINISTER FOR S & T AND EARTH SCIENCES (FAX NO.23316745) SECRETARY, MOES (FAX NO. 24629777) H.Q. (INTEGRATED DEFENCE STAFF AND CDS) (FAX NO. 23005137/23005147) DIRECTOR GENERAL, DOORDARSHAN (23385843) DIRECTOR GENERAL, AIR (23421105, 23421219) PIB MOES (FAX NO. 23389042) UNI (FAX NO. 23355841) D.G. NATIONAL DISASTER RESPONSE FORCE (NDRF) (FAX NO. 26105912, 2436 3260) DIRECTOR, PUNCTUALITY, INDIAN RAILWAYS (FAX NO. 23388503) CHIEF SECRETARY, GUJARAT (FAX NO. 079-23250305) CHIEF SECRETARY, DAMAN & DIU (FAX NO. 0260-2230775) CHIEF SECRETARY, DADRA & NAGAR HAVELI (FAX NO. 0260-2645466) CHIEF SECRETARY, GOA (FAX NO. 0832-2415201) CHIEF SECRETARY, MAHARASHTRA (FAX NO. 022- 22028594) CHIEF SECRETARY, KARNATAKA (FAX NO. 080-22258913) CHIEF SECRETARY, KERALA (FAX NO. 0471-2327176) ADMINISTRATOR, LAKSHADWEEP ISLANDS (FAX NO. 0413-262184) CHIEF SECRETARY, ANDHRA PRADESH (FAX NO. 0863-2441029, 08645-246600) CHIEF SECRETARY, TAMIL NADU (FAX NO 044-25672304) CHIEF SECRETARY, PUDUCHERRY (FAX NO 0413-2334145) CHIEF SECRETARY, GOVT. OF GUJARAT (FAX NO. 079-23250305) ADMINISTRATOR, ANDAMAN & NICOBAR ISLANDS (FAX NO. 03192-232656)

Sub: (A) Deep Depression over Eastcentral Arabian Sea

(B) Low pressure area over Southeast Bay of Bengal & adjoining areas of East Equatorial Indian Ocean

#### (A) Deep Depression over Eastcentral Arabian Sea

Deep Depression over Eastcentral Arabian Sea moved west-northwestwards with a speed of 13 kmph during past 06 hours and lay centered at 1730 hrs IST of today, the 15<sup>th</sup> December 2022 over the same region near latitude 14.1<sup>o</sup>N and longitude 66.8<sup>o</sup>E about 720 km west-northwest of Aminidivi (Lakshadweep), about 770 km west-southwest of Panjim (Goa) and 1400 km east-southeast of Salalah (Oman).

It is very likely to move nearly westwards over central Arabian Sea away from Indian coast, maintain intensity of deep depression till early hours of tomorrow, the 16<sup>th</sup> December and weaken gradually thereafter. It would move nearly westwards till 16<sup>th</sup> December evening and then recurve west-southwestwards/southwestwards.

# Forecast Track and Intensity:

Date/Time(IST)	Forecast Lead Period	Position (Lat. <sup>⁰</sup> N/ long. <sup>⁰</sup> E)	Maximum sustained surface wind speed (kmph)	Category of cyclonic disturbance
15.12.22/1730	00	14.1/66.8	55-65 gusting to 75	Deep Depression
16.12.22/0530	12	14.2/65.2	50-60 gusting to 70	Deep Depression
16.12.22/1730	24	14.3/63.7	45-55 gusting to 65	Depression
17.12.22/0530	36	14.2/62.2	40-50 gusting to 60	Depression
17.12.22/1730	48	13.7/60.6	25-35 gusting to 45	Well Marked Low

# Warnings:

(i) Heavy Rainfall warning: No warning as the deep depression is moving away from Indian coast.

(ii) Wind warning (warning graphics enclosed):

- Southeast Arabian Sea: Squally weather with wind speed reaching 40-50 kmph gusting to 60 kmph is prevailing and likely to decrease gradually becoming 35-45 kmph gusting to 55 kmph by 16<sup>th</sup> morning.
- Eastcentral Arabian Sea: Squally weather with wind speed reaching 55-65 kmph gusting to 75 kmph is prevailing around the system center and is likely to decrease gradually becoming 45-55 kmph gusting to 65 kmph by 16<sup>th</sup> morning. It will gradually decrease further becoming 35-45 kmph gusting to 55 kmph by 17<sup>th</sup> morning.
- Westcentral Arabian Sea: Squally weather with wind speed reaching 40-50 kmph gusting to 60 kmph is prevailing over Westcentral Arabian Sea. It is likely to become 50-60 kmph gusting to 70 kmph by 16<sup>th</sup> December morning and continue till 16<sup>th</sup> December afternoon. It will decrease gradually thereafter becoming 40-50 kmph gusting to 60 kmph by 17<sup>th</sup> morning and improve thereafter.
- Southwest Arabian Sea: Squally weather with wind speed reaching 35-45 kmph gusting to 55 kmph is prevailing over the region and is likely to become 45-55 kmph gusting to 65 kmph during 16<sup>th</sup> morning to 17<sup>th</sup> December morning. It will gradually decrease thereafter.

# (iii) Sea Condition

- Southeast Arabian Sea: Sea Condition is likely to be rough to very rough till 16<sup>th</sup> morning and improve thereafter.
- Eastcentral Arabian Sea: Sea Condition is likely to be rough to very rough till 17<sup>th</sup> morning and improve thereafter.
- Westcentral Arabian Sea: Sea Condition is likely to be rough becoming rough to very rough from 16<sup>th</sup> morning to 17<sup>th</sup> December morning and improve thereafter.
- Southwest Arabian Sea: Sea Condition is likely to be rough becoming rough to very rough during 16<sup>th</sup> morning to 17<sup>th</sup> December morning and improve thereafter.

# (iv) Fishermen Warning:

Fishermen are advised not to venture into

- Southeast Arabian Sea till 16<sup>th</sup> December morning.
- **Eastcentral Arabian Sea** till 17<sup>th</sup> morning.
- Westcentral & Southwest Arabian Sea till 17<sup>th</sup> December.

#### (B) Low pressure area over Southeast Bay of Bengal & adjoining East Equatorial Indian Ocean

The **Low Pressure Area** over Southeast Bay of Bengal & adjoining East Equatorial Indian Ocean persists over the same region at 1730 hours IST of today, the 15<sup>th</sup> December. It is likely to move gradually westwards and become **Well Marked Low Pressure Area** over the same region during next 12 hours. Thereafter, it would continue to move westwards and maintain its intensity over South Bay of Bengal till morning of 17<sup>th</sup> December 2022.

#### Warnings:

#### (i) Heavy Rainfall Warning:

Light to moderate rainfall at many places with heavy rainfall at isolated places is very likely over Andaman & Nicobar Islands on 15<sup>th</sup> and 16<sup>th</sup> December, 2022.

### (ii) Wind warning:

- Squally weather with wind speed reaching 35-45 kmph gusting to 55 kmph is very likely over south Andaman Sea on 15<sup>th</sup> December.
- Squally wind speed reaching 35-45 kmph gusting to 55 kmph is likely over Southeast Bay of Bengal till 16<sup>th</sup> December.
- Squally wind speed reaching 35-45 kmph gusting to 55 kmph is likely to prevail over Southwest Bay of Bengal on 16<sup>th</sup> and 17<sup>th</sup> December

## (iii) Sea condition: Sea condition is likely to be rough over

- South Andaman Sea on 15<sup>th</sup> December.
- Southeast Bay of Bengal till 16<sup>th</sup> December.
- Southwest Bay of Bengal on 16<sup>th</sup> and 17<sup>th</sup> December.

#### (iv) Fishermen Warning (warning graphics enclosed)

Fishermen are advised not to venture into:

- South Andaman Sea on 15<sup>th</sup> December.
- Southeast Bay of Bengal till 16<sup>th</sup> December.
- Southwest Bay of Bengal on 16<sup>th</sup> and 17<sup>th</sup> December.

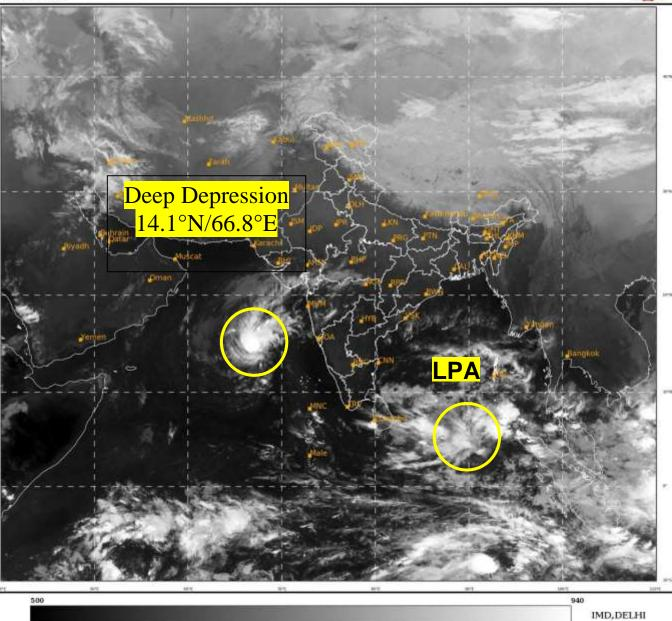
# Both the systems are under continuous surveillance and the next message will be issued at 0230 hours IST of 16<sup>th</sup> December, 2022.

(Ananda Kumar Das) Scientist E, Cyclone Warning Division, New Delhi

Copy to: ACWC Mumbai/ ACWC Chennai/ /CWC Ahmedabad/ CWC Thiruvananthapuram/MC Goa

*LEGEND*: Heavy Rainfall: 64.5 to 115.5mm, Very Heavy Rainfall: 115.6 to 204.4mm Most Places: more than 76% of total stations, Isolated Places: Less than 25% of total SAT : INSAT-3D IMG IMG\_TIR1 10.8 um L1C Mercator

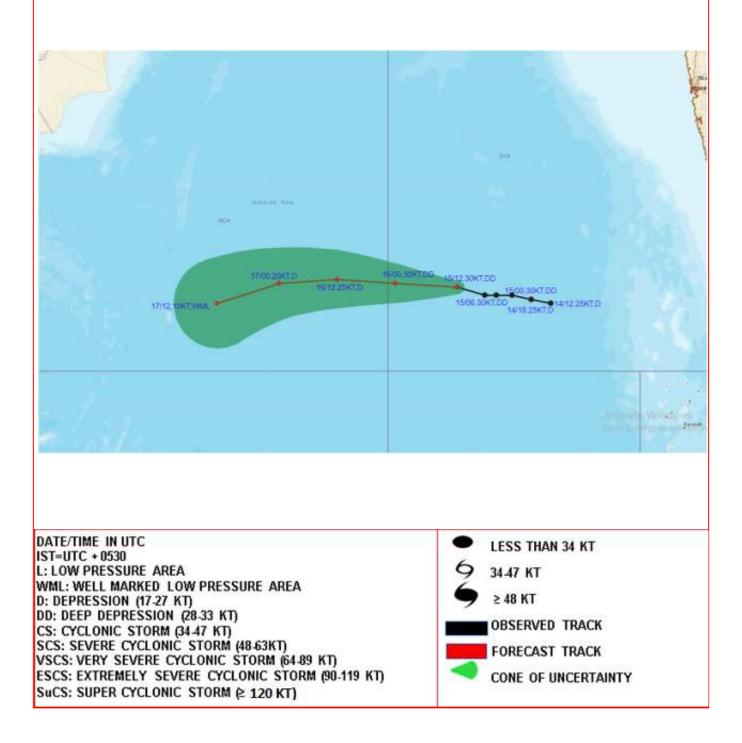
15-12-2022/(1400 to 1426) GMT 15-12-2022/(1930 to 1956) IST



LPA – Low Pressure Area

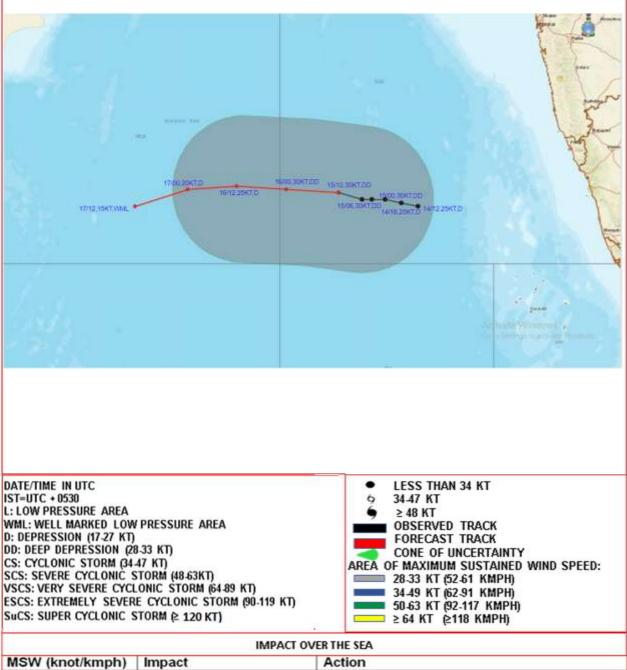


**OBSERVED AND FORECAST TRACK OF DEEP DEPRESSION OVER** EASTCENTRAL ARABIAN SEA BASED ON 1200 UTC OF 15<sup>TH</sup> DECEMBER, 2022





OBSERVED AND FORECAST TRACK ALONGWITH QUADRANT WIND DISTRIBUTION OF DEEP DEPRESSION OVER EASTCENTRAL ARABIAN SEA BASED ON 1200 UTC OF 15<sup>TH</sup> DECEMBER, 2022



MSW (knot/kmph)	Impact	Action	
28-33 (52-61)	Very rough seas	Total suspension of fishing operations	
34-49 (62-91)	High to very high seas	Total suspension of fishing operations	
50-63 (92-117)	Very high seas	Total suspension of fishing operations	
≥ 64 (≥118)	Phenomenal	Total suspension of fishing operations	

